


Midstate Trail Conservation Partnership



Saving A Massachusetts Treasure

The Midstate Trail (MST) is a 92-mile scenic trail stretching from Rhode Island to New Hampshire and spanning 14 communities in Worcester County, from Ashburnham to Douglas. Originally developed in the 1920's, the MST evolved from a number of small paths and a continuous section extending from Mt. Watatic to Mt. Wachusett. The trail that hikers enjoy today largely coalesced into its current form in the 70's. Since then, it has been blazed, improved and maintained by a spirited group volunteers that form the MST Committee of the Worcester Chapter of the Appalachian Mountain Club. Now the challenge is to permanently preserve this Massachusetts treasure.

Hikers enjoy the Midstate on National Trails Day Colin Novick

MIDSTATE TRAIL

Total Miles: 92

Protected Trail Miles: 55

Trail Vital Signs:

Miles Protected: 59.3% Miles Unprotected: 22.4% Miles On-Road: 18.3%

Hikers per year: 2500-3000

Annual volunteer hours: 1854 hours

Estimated value of volunteer contribution: \$49,815.00

Bog and stringer bridging installed: 950 feet

Scenic Viewpoints:

Crow Hills, Mt. Watatic, Mt. Wachusett, Stodge Meadow Pond (Mt. Hunger)

Trail Communities:

Ashburnham, Ashby, Westminster, Princeton, Hubbardston, Barre, Rutland, Oakham, Leicester, Spencer, Charlton, Oxford, Sutton, Douglas

Long-Distance Trail Connections:

Mass Central Rail Trail, Rhode Island North-South Trail, Southern New England Trunkline Trail





A New Partnership to Conserve the Trail

The Midstate Trail Conservation Partnership is a new collaboration between local communities, land trusts, trail groups, planning boards, conservation commissions and others passionate about preserving lands and access for the Midstate Trail. With assistance from the National Park Service, the partnership was formed in January 2015. Representatives include Appalachian Mountain Club, Common Ground Land Trust, Greater Worcester Land Trust, Massachusetts Department of Recreation and Conservation (DCR), North County Land Trust, Opacum Land Trust, and Westminster Planning Board.

Conserving the Midstate Trail: 2015 Goals

- Identify and advance new opportunities for protecting the MST
- · Recruit additional partners
- Plan a trailwide event for National Trails Day



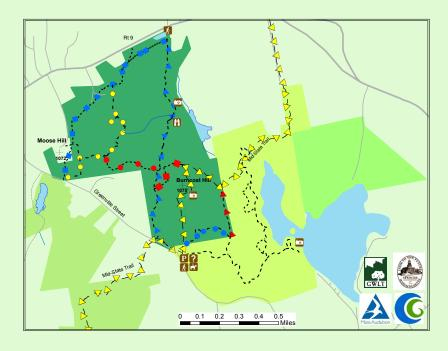
Along the MST: Sibley Farm in Spencer Nathan Goshgarian



View of Stodge Meadow Pond, Ashburnham Ted Hoosick

Protecting the Midstate Trail: Sibley Farm


The recent conservation of Sibley Farm in Spencer represents a model success for protection of the MST and for land conservation in Massachusetts. Comprised of beautiful open fields, forestlands and wetlands, the 225-acre farm provides new trail linkages to the MST and to the Massachusetts Audubon Society's Burncoat Pond Wildlife Sanctuary and Spencer State Forest. The Massachusetts Audubon Society worked with five landowners, who agreed to sell 225 acres that make up Sibley Farm in 2014. In total, 575 acres of land were protected in perpetuity.



66

I write today in strong
support of the Midstate Trail
Conservation Partnership....The
great Massachusetts poet and
conservationist, Henry David
Thoreau once wrote 'I believe
that there is a subtle magnetism in
nature, which, if we unconsciously
yield to it, will direct us aright.'"

- Massachusetts Congressman James P. McGovern.



To purchase a trail guide visit: www.midstatetrail.org/purchase All proceeds go towards the MST Committee of the AMC Worcester Chapter.



Midstate Trail Crew Mark DuBois

MST BRIDGING PROJECT: Another outstanding success for the Midstate Trail Crew was the amazing MST bridging project. In the past five years, volunteers coordinated by the MST Committee built 90 sections (950 feet!) of bog and stringer bridges in 9 of the 14 MST trail communities. The bridges allow universal accessibility in many areas and keep the trail open during rainy months.

TRAIL PROTECTION IN CHARLTON: Gunter Estates is an open space development cluster proposed along the Midstate Trail in the town of Charlton. This 59 home neighborhood will be built around the Midstate Trail, giving the residents easy access to the trail and the public access to the 100 acres of Gunter Farm. This development will ensure the protection of this trail section.

NEW CONNECTOR TRAILS / THE WORCESTER LINK: A new connector trail is envisioned to provide Worcester hikers direct access to the MST. The Greater Worcester Land Trust is leading the development of the connector section. Do you have an idea for an MST Connector? Let us know.

NATIONAL TRAILS DAY 2015: Keep an eye out for news on our National Trails Day event on Saturday, June 6th.

























Contact

SAMANTHA EATON

Midstate Trail Conservation Partnership (MSTCP) Outreach Coordinator midstatetrail@gwlt.org 508.795.3838 x 4

KIMBALL SIMPSON

Appalachian Mountain Club – Worcester Chapter - Midstate Trail Committee kimts@aol.com 508.366.0485